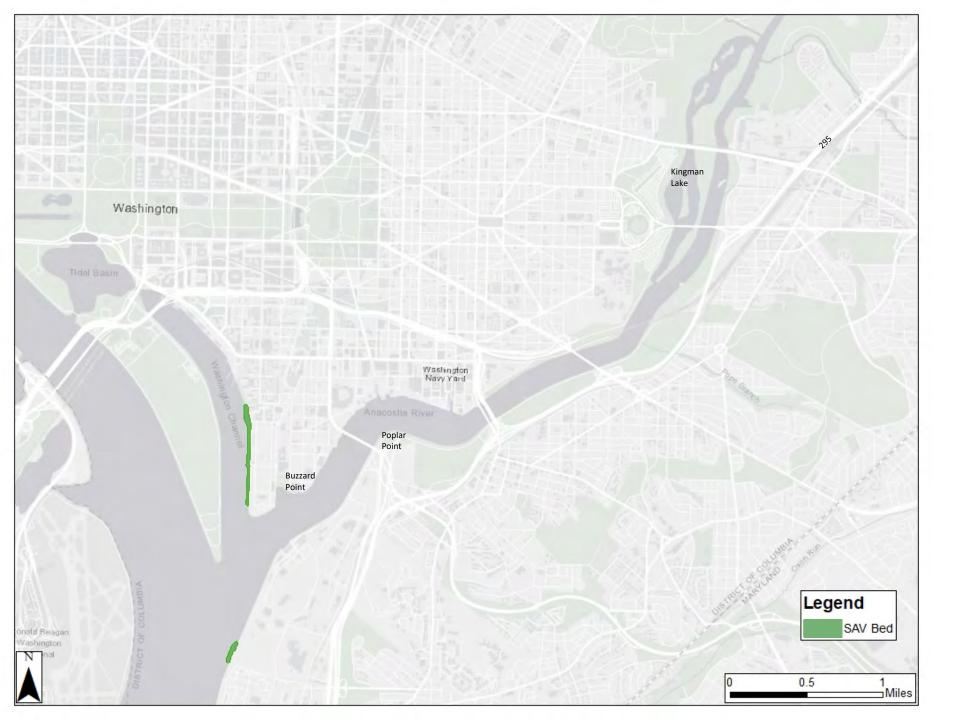




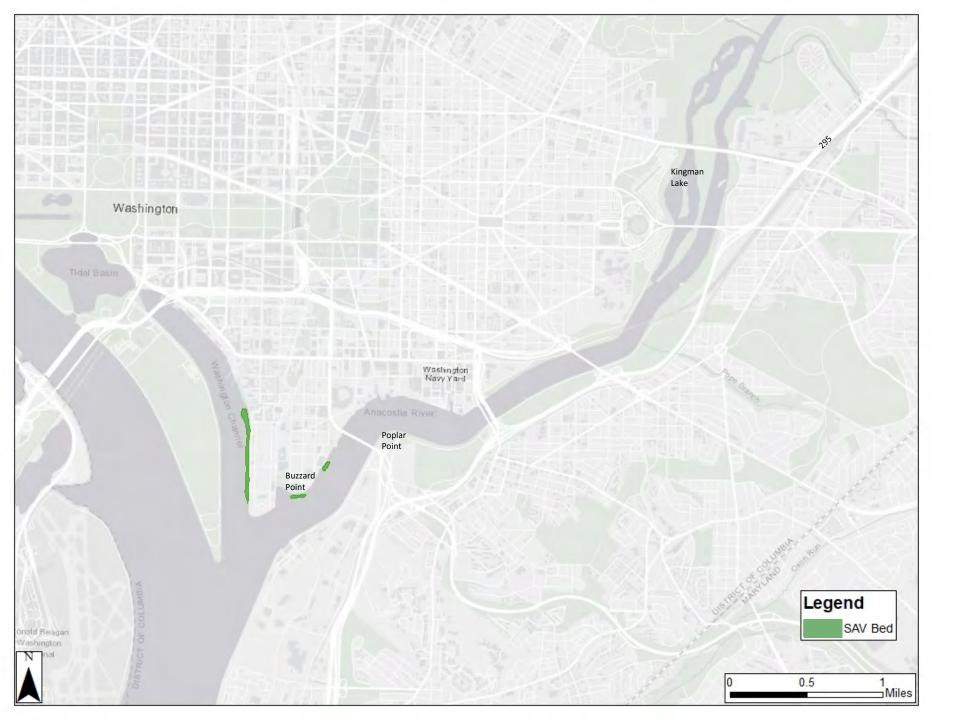
11.52 acres



8.9 acres



5.46 acres



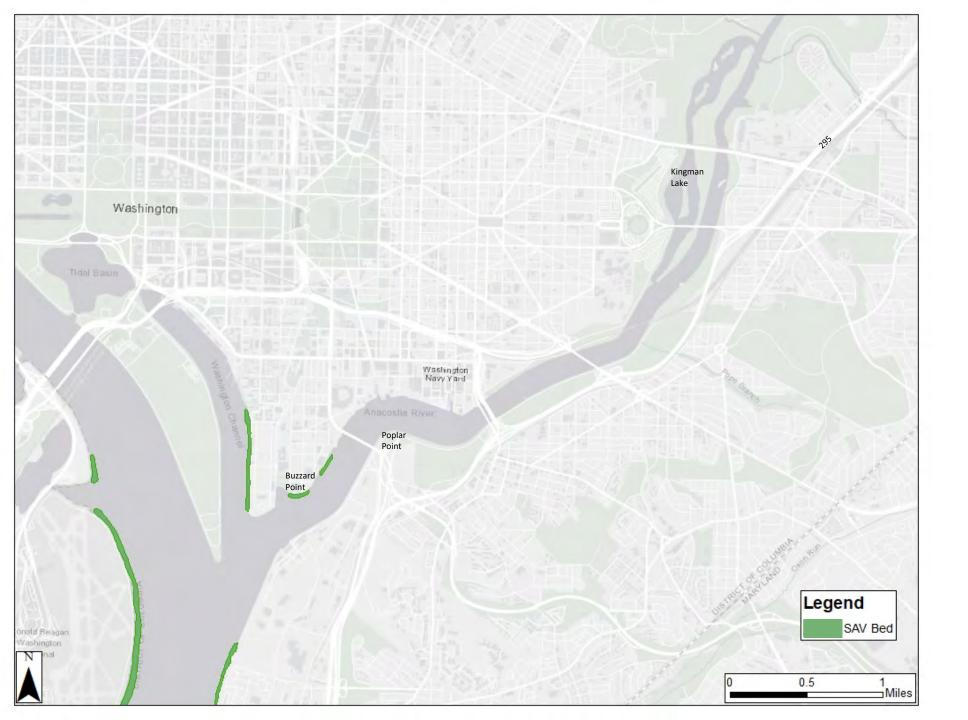
9.41 acres



10.38 acres

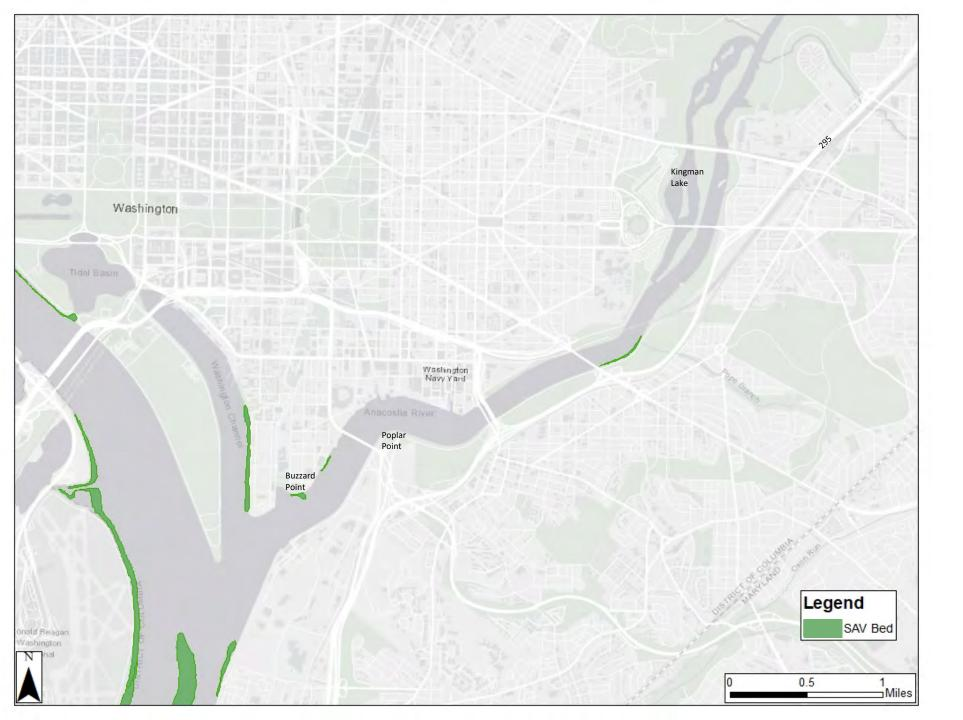


9.81 acres

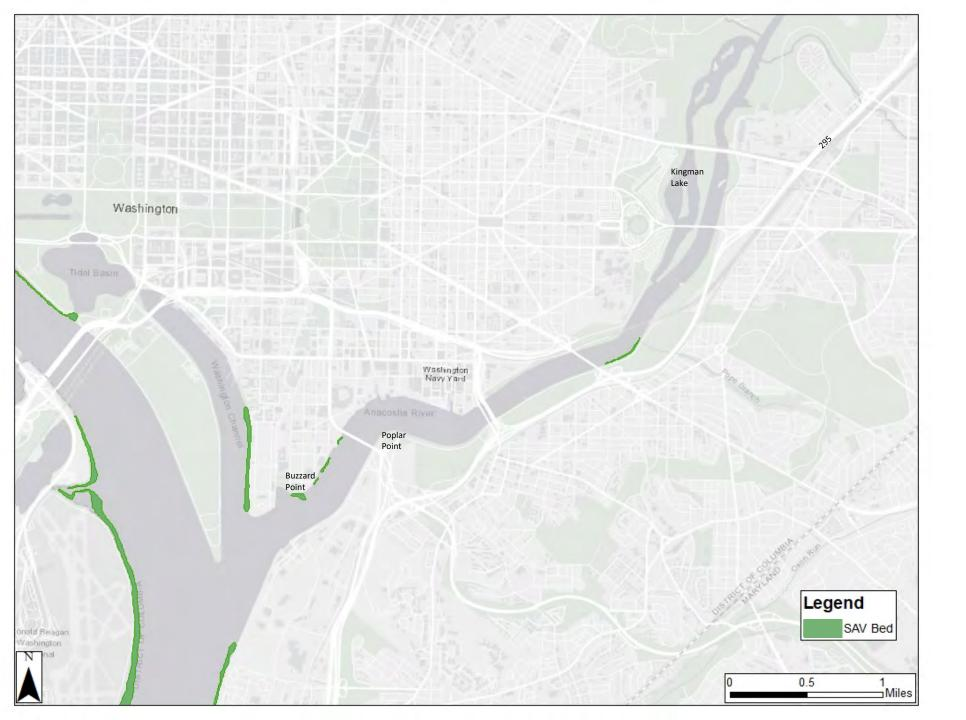


12.38 acres

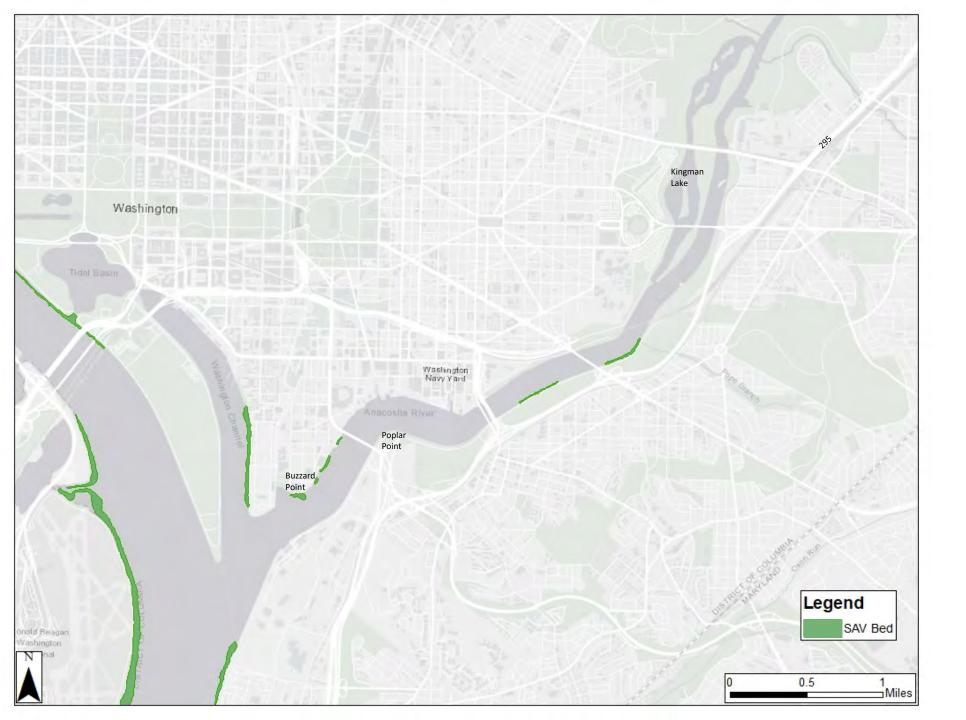
12.08 acres



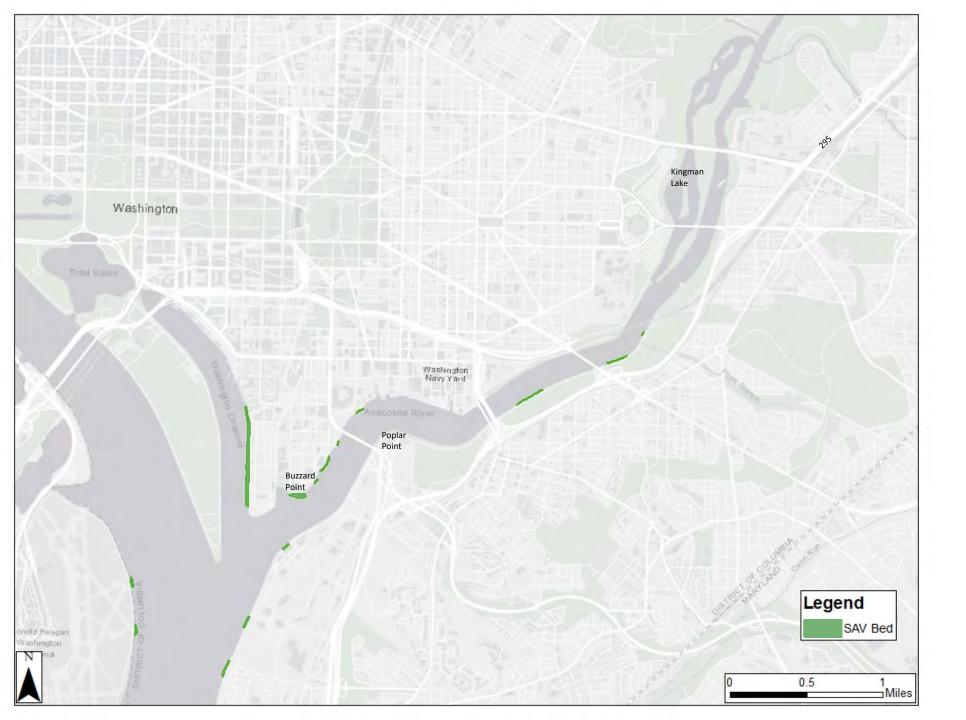
13.07 acres



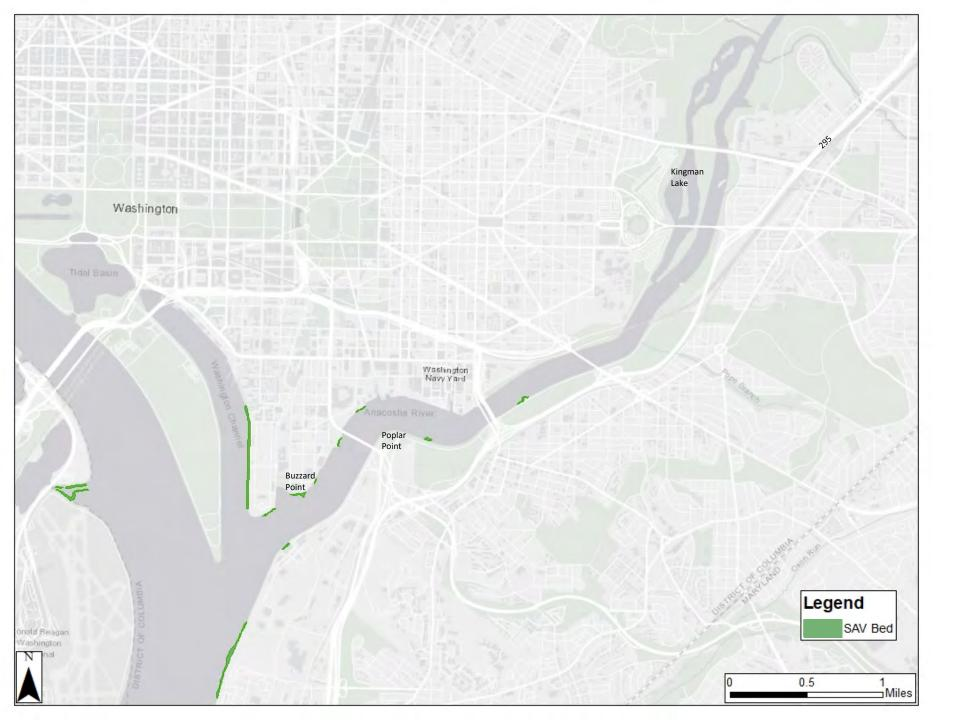
14.18 acres



15.49 acres



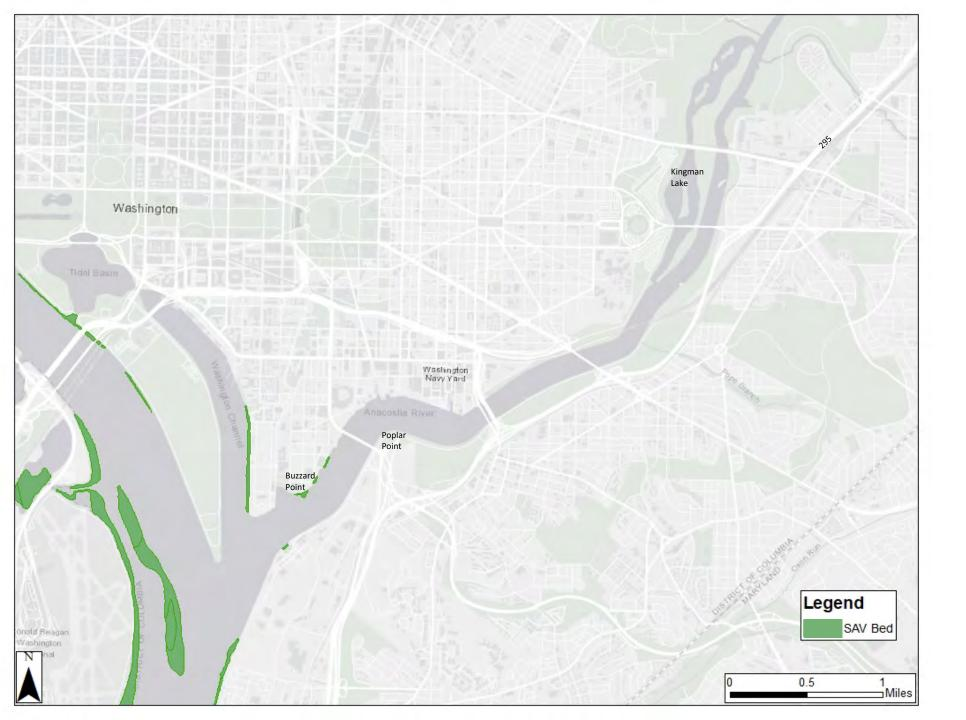
13.64 acres



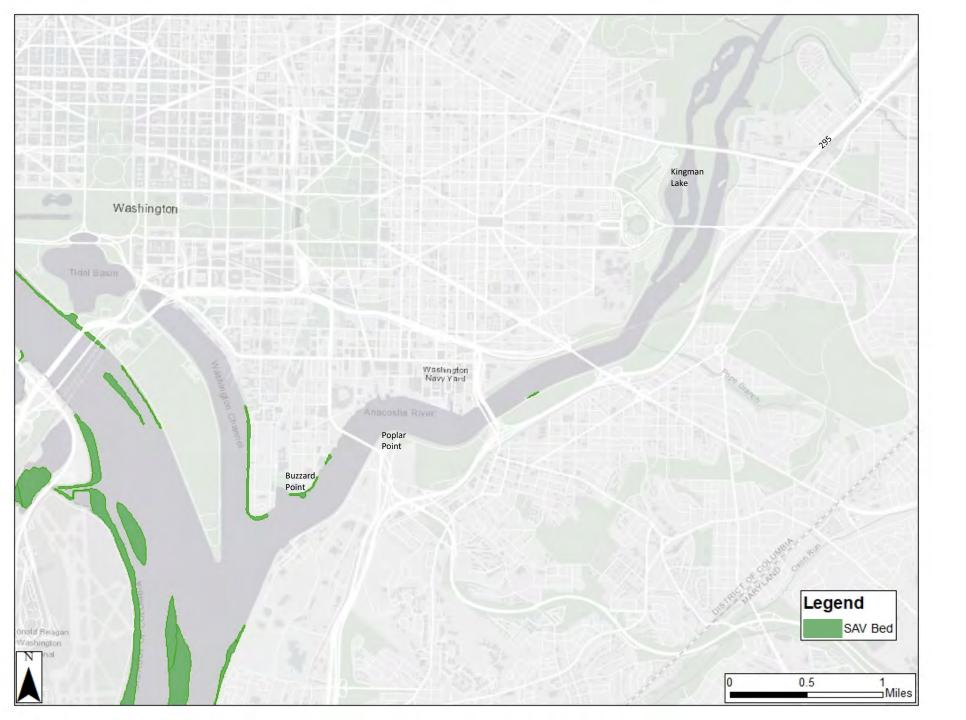
8.45 acres



5.86 acres



8.75 acres



10.55 acres

Washington Poplar Point Buzzard Point Legend SAV Bed

2001

4.27 acres

Washington Poplar Point Buzzard Point Legend SAV Bed

2002

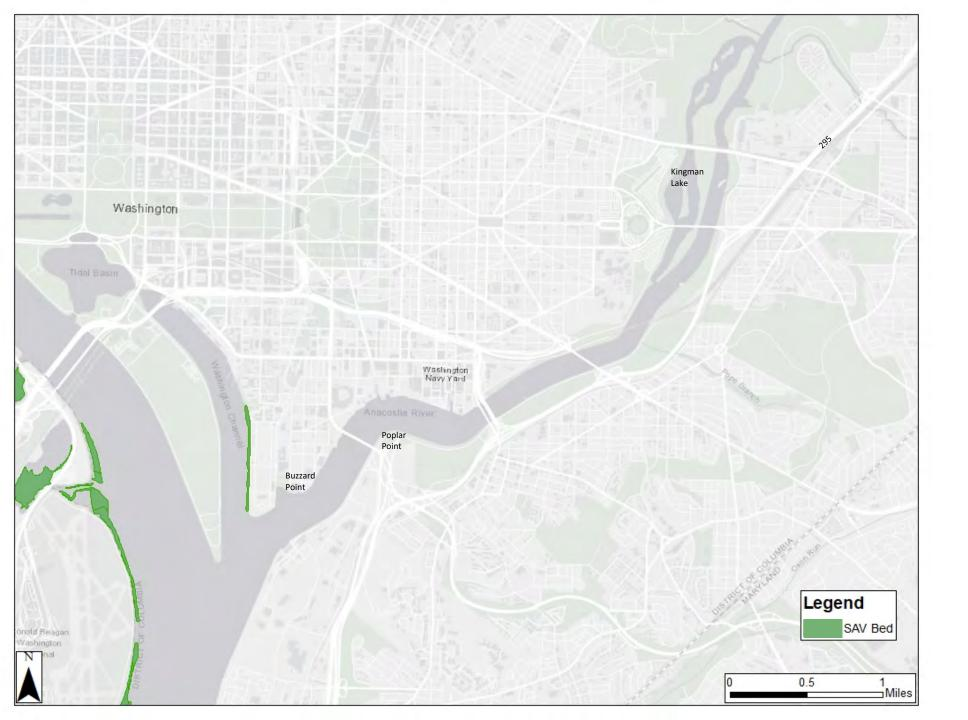
6.67 acres

Legend SAV Bed

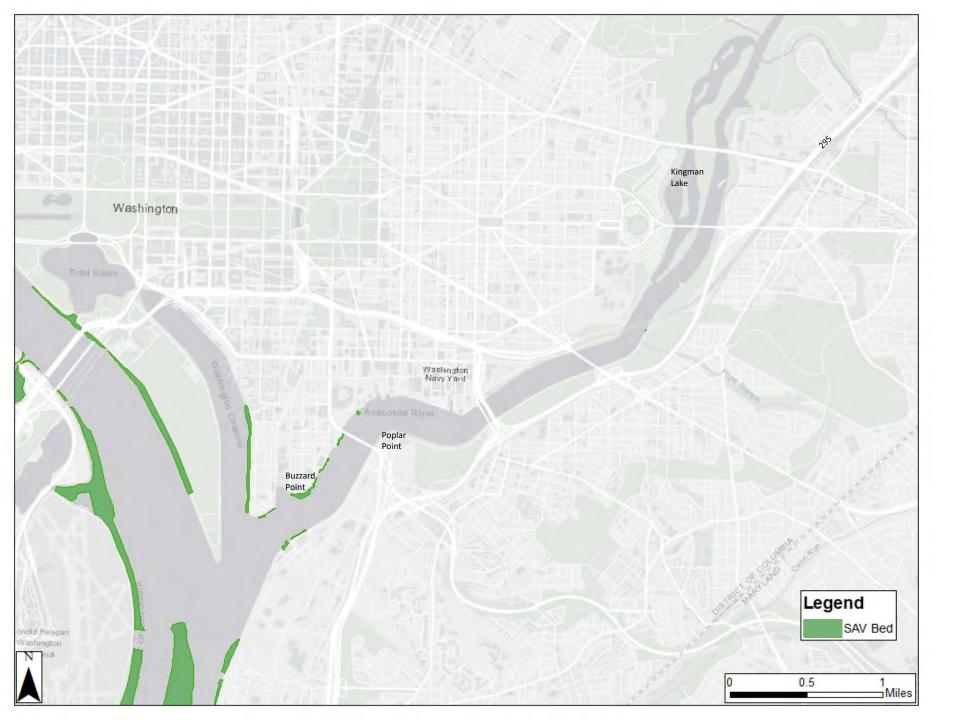
2003 -2012

0 acres


0.94 acres



6.00 acres



7.36 acres



12.59 acres

23.87 acres



6.31 acres

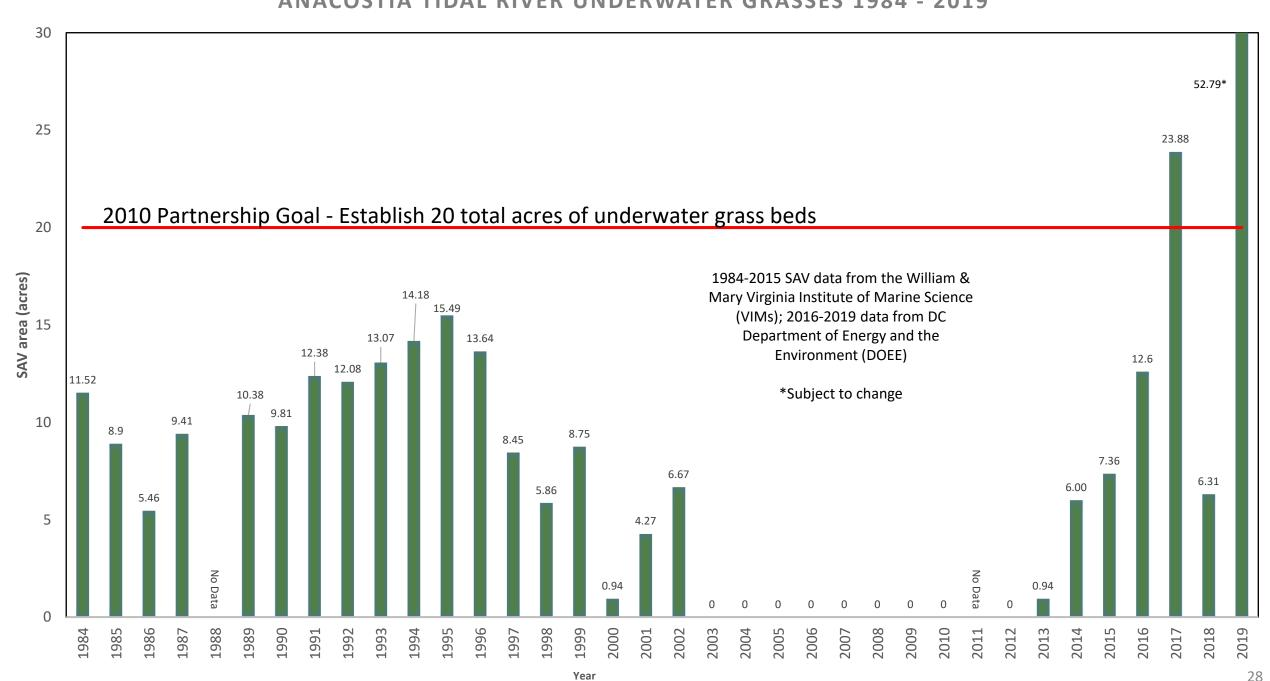
Washington Poplar Buzzard Legend SAV Bed

Provisional 2019


52.78* acres

* Subject to change

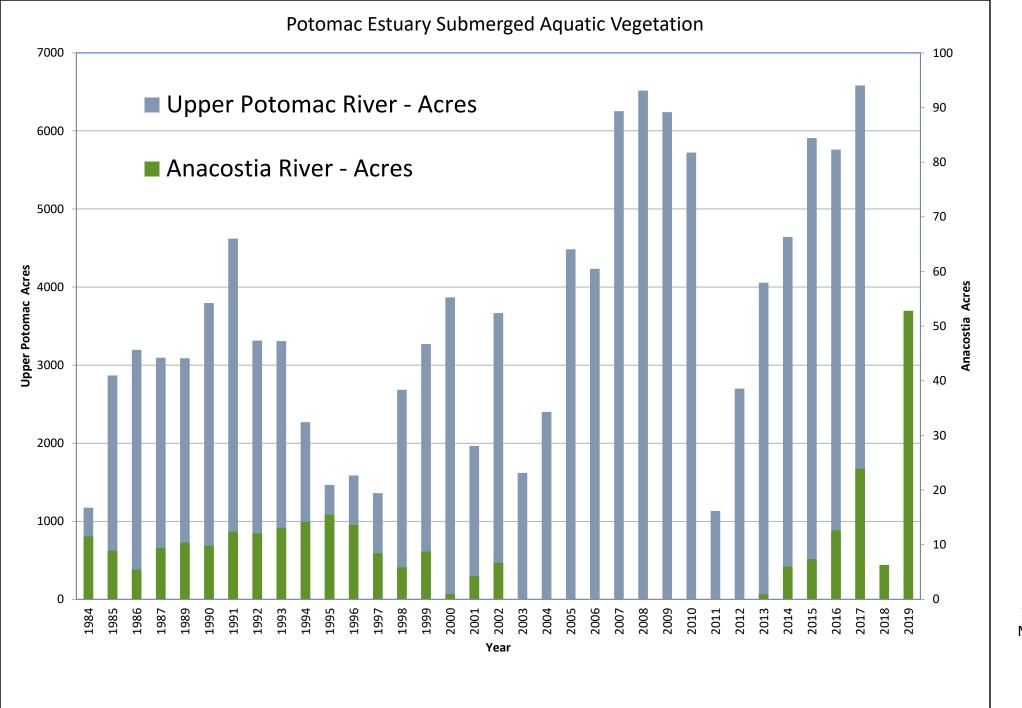
ANACOSTIA TIDAL RIVER UNDERWATER GRASSES 1984 - 2019











1984-2015 SAV data from the William & Mary Virginia Institute of Marine Science (VIMs); 2016-2019 data from DC Department of Energy and the Environment (DOEE)

31